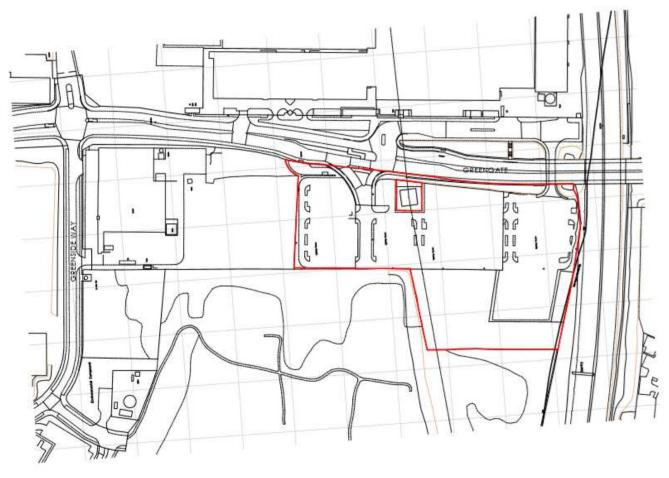
Planning Committee Meeting 13 May 2020

PA/344381/20: Proposed development comprising of Class B1, B2 or B8 units, associated parking, landscaping and infrastructure.

Land west of Greengate, Oldham, M24 1SE



Site Location Plan



Proposed layout



Aerial view from the east – approximate site boundary



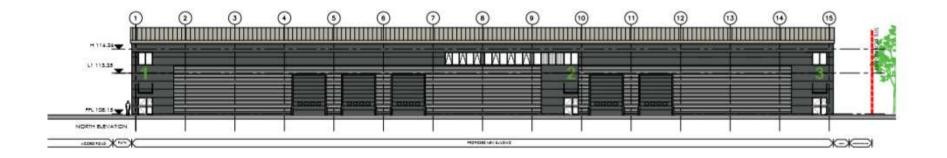
Aerial view from the south – approximate site boundary








Unit E: Proposed elevations





View north-west across the site from bridge over M60



8

View north-west across the site from Greengate



Site Location Plan

